

Restoration Project


#### **Bassett Creek Watershed Management Commission**





#### Upstream of Project Area:

Looking upstream of flood control structure in park; not in Project Area



Looking downstream from flood control structure in park. Upper limit of Project Area (Reach 1); within disc golf course.



Looking at flood control structure in park. Upper limit of Project Area (Reach 1); within disc golf course.




Just downstream of flood control structure in park. Reach 1 of Project Area; within disc golf course.



Reach 1 of Project Area; within disc golf course in park at one of several footbridges.



Reach 1 of Project Area; within disc golf course in park; eroding banks; heavily wooded; heavy foot traffic



Reach 1 of Project Area; within disc golf course in park; heavily wooded; heavy foot traffic



Reach 1 of Project Area; within disc golf course in park; heavily wooded; heavy foot traffic






Reach 2 of Project Area; within disc golf course in park; some bank vegetation



Reach 2 of Project Area; within disc golf course in park; at bend in creek; bank erosion



Reach 2 of Project Area; within disc golf course in park; reed canary grass; more light here



Reach 2 of Project Area; within disc golf course in park; reed canary grass and wetland area on left (north side of creek); more light here



Reach 2 of Project Area; within disc golf course in park; reed canary grass and wetland area on north side of creek; more light here



Reach 2 of Project Area; within disc golf course in park; reed canary grass and wetland area across creek; more light here




Reach 2 of Project Area; downstream of disc golf course in park; just upstream of Fernbrook Lane; reed canary grass, brush, wetland on left; incised channel; more light here



# Adjacent to Reach 2; swale from parking lot to stream; heavy foot traffic and erosion



Beginning of Reach 3; downstream side of culvert under Fernbrook Lane



#### Reach 3 just downstream of Fernbrook Lane; erosion, shady area



Reach 3; bend in stream with significant erosion on steep bank; shady area



Reach 3; significant erosion; shady area; no understory vegetation to hold soils in place



Reach 3; significant erosion on bend in creek; shady area; no understory vegetation to hold soils in place



Reach 3; woody debris in channel altering stream flow

## **Project Information:**

www.bassettcreekwmo.org Under "Capital Improvement Projects" <u>https://www.facebook.com/BCWMC</u>

### Questions or comments? Contact BCWMC Administrator, Laura Jester laura.jester@keystonewaters.com 952-270-1990